

NPOESS Status

Peter A. Wilczynski
Environmental Satellite Program Executive Office
Senior Strategic Plans & Policy Advisor

October 2006



How Did We Get There?

- Program experienced severe cost and schedule problems in the development of its sensor suite [VIIRS, CMIS]
 - Jan 05: the System Program Director announced delay in meeting NPOESS Preparatory Program (NPP) launch date
- 31 Jan 2005: NPOESS Tri Agency (DoD, NOAA, NASA) EXCOM directed IRT to look at NPP
 - 19 Aug: EXCOM receives results of NPP IRT, and then directed an IPA and OSD CAIG review of the entire NPOESS program
- 28 Sep 2005: SecAF notified Congress of PAUC threshold breach greater than 15% which triggered Nunn-McCurdy (N-M) breach notification
 - 22 Nov: IPA and OSD CAIG brief EXCOM of PAUC and APUC growth much greater than 25% (PAUC 82%, APUC 202%)
- 30 Nov 2005: the acting SPD signed a program deviation report, PAUC and APUC will be greater than 25%
- 23 Dec 2005: USecAF sent "reasonable cause letter" to USD(AT&L) of PUAC and APUC breaches greater than 25%
- 11 Jan 2006: SECAF notified Congress by letter of N-M certification breach



Nunn-McCurdy Summary

- Sep 05: Notification of at least 15% cost breach
- Jan 06: Notification of at least 25% cost breach
 - Jan Jun 06: OSD led N-M certification process
 - 5 Jun 06: USD (AT&L) certified restructured program
- Certification Determination
 - NPOESS requirements validated by the JROC plus NASA and DOC
 - Initial system must perform to the same levels as DMSP / POES core sensors
 - System design flexible—enables spiral development to IORD capability
 - CAIG cost estimate executable
- Acquisition Decision Memorandum's Major Direction
 - Fund to CAIG estimate
 - Award fee approach consistent with new DoD / AF / DOC guidance
 - Maintain EXCOM approved management structure
 - Quarterly reviews with senior contractor management
 - Two Orbit Program Plan
 - De-manifest sensors—continue to fund integration
 - Terminate CMIS—compete Micro-wave imager with reduced requirements



PEO Organization*

* As <u>Approved</u> by the EXCOM on <u>March 14, 2006</u>

NPOESS EXCOM

Dr. M. Griffin - Administrator of NASA
Dr. R. Sega – Under Secretary of the Air Force
VADM (ret.) C. Lautenbacher – Under Secretary of
Commerce for Oceans and Atmosphere

Environmental Satellites Program Executive Office (PEO)

Brig Gen S. Mashiko – PEO

Deputy PEO (NOAA) - Vacant

Senior Policy/Plans - P. Wilczynski (NOAA)

Senior Policy/Plans - Vacant

Chief Engineer - K. Anderson (NASA)

Chief Scientist - Vacant

Senior DoD - Maj T. Cole

Senior NOAA - M. Tanner

Senior NASA - A. Carson

Senior Budget Advisor - K. Gilmore

Senior Tech. Advisor - M. Haas

Senior Comm. Advisor - T. Bucher

SUAG Rep - Lt Col M. Bonadonna

PEO Portfolio

POES MGR

M. Mignogno (NOAA)

NPOESS SPD

Col D. Stockton (USAF)

ATP DIR

S. Schneider (NASA)

OPS DIR

B. Needham (NOAA)

DMSP SPD

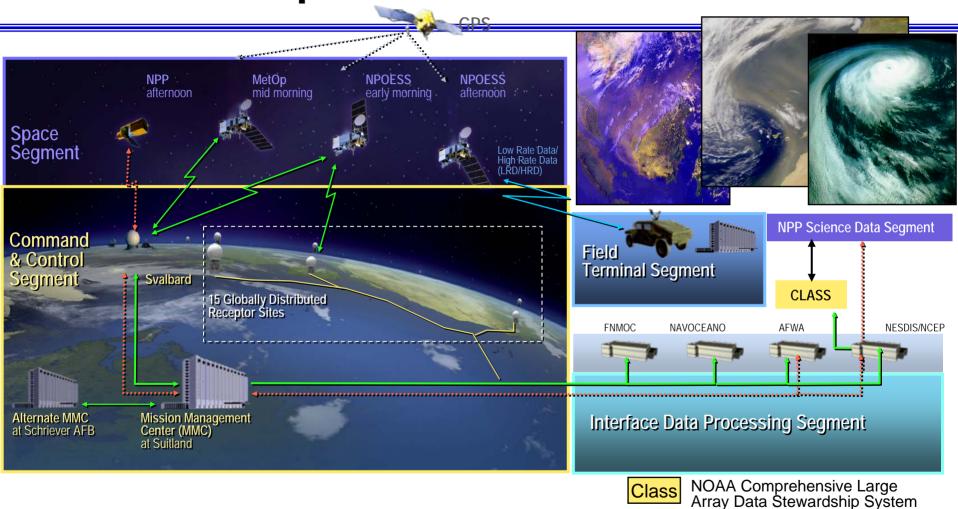
Col B. Smith (USAF)

NPP PROJ MGR

K. Schwer (NASA)



Post NM NPOESS Top Level Architecture

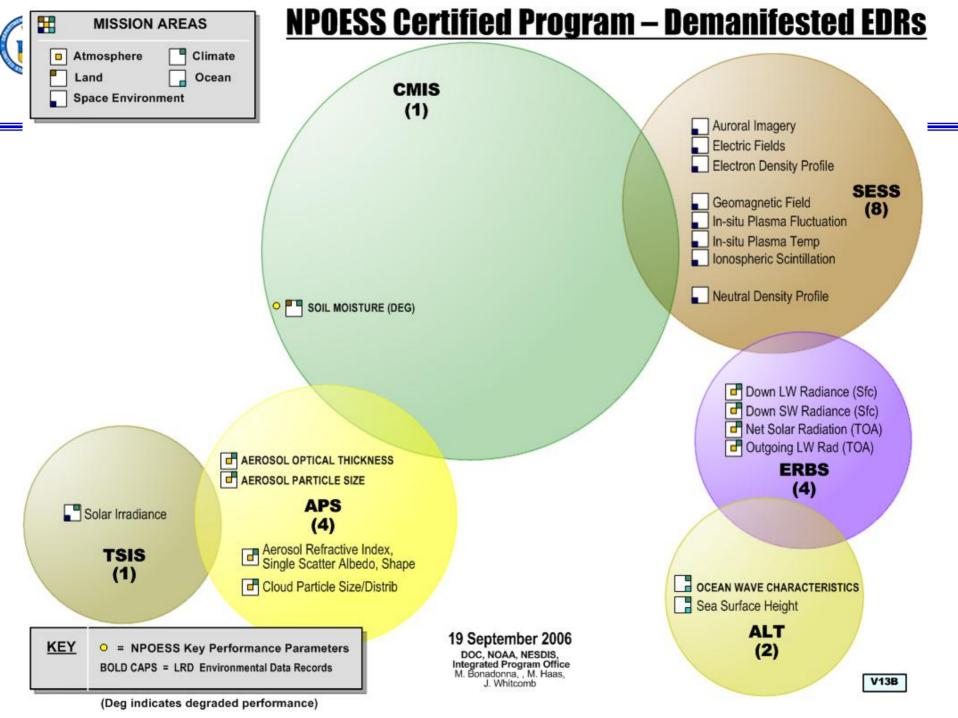


Global Connection— High Speed Network for Rapid Data Dissemination

NPOESS Data & Control Flow

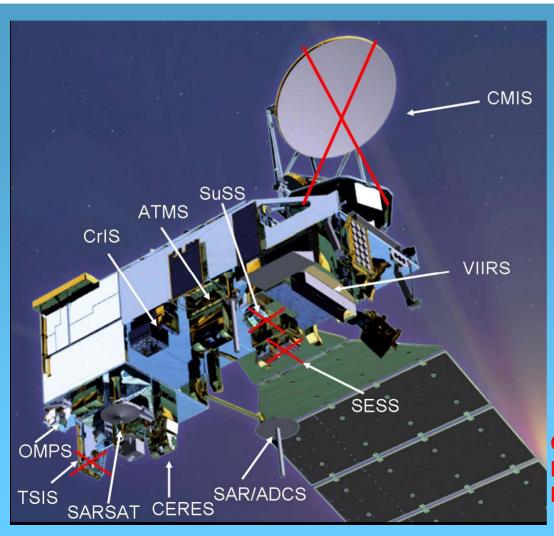
NPP Data & Control Flow

NPOESS Certified Program - 38 EDRs MISSION AREAS (2 Degraded) Atmosphere Climate Land Ocean Space Environment MIS (16)**CLOUD LIQUID WATER** SEM PRECIPITATION TYPE/RATE (5) PRECIPITABLE WATER ALBEDO (SURFACE) SEA SURFACE WINDS Auroral Boundary **CLOUD BASE HEIGHT** CLOUD ICE WATER PATH Auroral Energy Deposition lce Surface Temperature **CLOUD COVER/LAYERS** Surface Wind Stress **CLOUD EFFECTIVE PART SIZE** Energetic lons **IMAGERY** TOTAL WATER CONTENT **CLOUD OPTICAL THICKNESS** Med Energy Chgd Parts Sea Ice Characterization **CLOUD TOP HEIGHT** SNOW COVER/DEPTH Supra-Therm-Aurora Prop **CLOUD TOP PRESSURE** SEA SURFACE TEMPERATURE **CLOUD TOP TEMPERATURE** ATM VERT MOIST PROFILE SOIL MOISTURE (DEG) LAND SURFACE TEMP ATM VERT TEMP PROFILE SURFACE TYPE PRESSURE (SURFACE/PROFILE) Net Heat Flux VIIRS Ocean Color/Chlorophyll (22)Cris/ATMS SUSPENDED MATTER **VEGETATION INDEX** (3)**AEROSOL OPTICAL THICKNESS AEROSOL PARTICLE SIZE** O₃ Total Column (also CrIS) O3 Profile (OMPS, Nadir Only, Dea) (Deg indicates degraded performance) **OMPS** (1)Underlined = NPP EDRs (24) 19 September 2006 KEY O = NPOESS Key Performance Parameters DOC, NOAA, NESDIS, Integrated Program Office V13A BOLD CAPS = LRD Environmental Data Records





NPOESS Satellite and Sensors

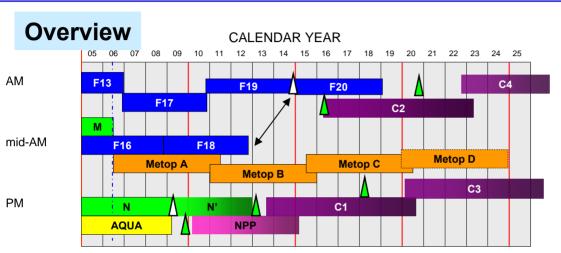


	PM	AM	NPP	
VIIRS	Х	X	X	
CMIS	0	0		
MIS (Rep)	C-3	X		
CrIS	Х	0	X	
ATMS	Х	0	X	
OMPS	N		N	
SESS	0	0		
SEM (Rep) X			
ADCS	X	X		
SARSAT	Х	X		
CERES	C-1			
ERBS	0			
TSIS		0		
ALT		0		
SuSS	0	0		

O = demanifested by Nunn McCurdy N = Nadir sensor only REP = Replaces



Certified NPOESS Program



End of Constellation Service Life: 2026+

Sensor Configuration

Core Sensors

- AM: VIIRS, Microwave Image/Sounder, SARSAT, ADCS
- PM: VIIRS, Microwave Imager/Sounder (C3), SARSAT, CrIS, ATMS, ADCS, CERES (C1), OMPS-Nadir, SEM, ACDS

GFE Sensors

APS, TSIS, OMPS-Limb, ERBS, Full SESS, SUSS, ALT

Description

- NPOESS bus sized to carry full sensor configuration
- Constellation of 2 EMD and 2 Production satellites
- Terminate CMIS; Compete new Microwave Imager/Sounder starting with C2
- NOAA/NASA forecasting models and selected climate continuity preserved
- Restructuring of NGST contract required; Renegotiation of NGST fee
- All secondary sensor integration planned and budgeted for
- DoD will lose day/night imagery in mid-AM for up to 8 years Gap duration contingent upon satellite performance
- Contractor and government management continuity preserved



Post Nunn McCurdy Sensors

Manifested

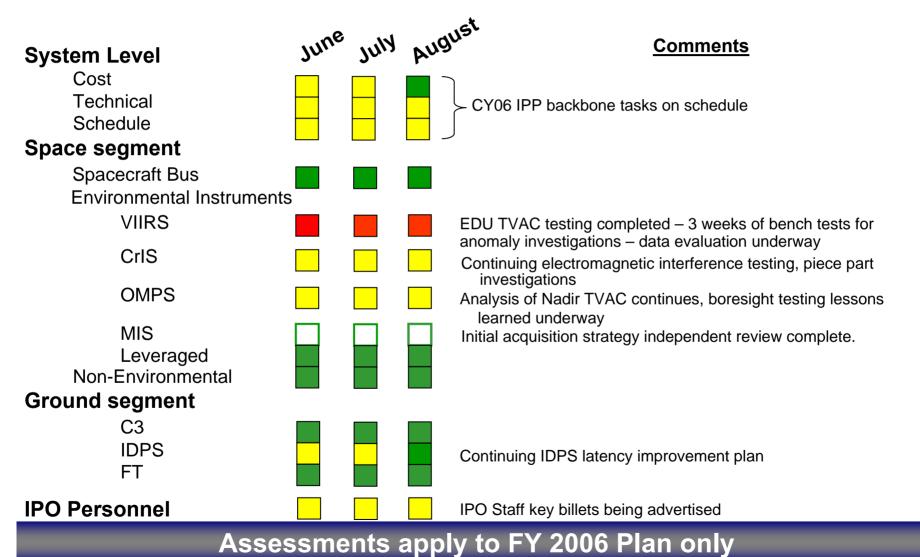
Satellite	NPP	C1	C2	С3	C4
Launch	Sep 2009	2013	2016	2020	2022
Nodal Time	1330	1330	0530	1330	0530
VIIRS	X	X	X	X	X
Microwave Imager/Sounder			X	X	X
CrIS	X	X		X	
ATMS	X	X		X	
OMPS Nadir	X	X		X	
SEM (MEPED and TED)		X		X	
CERES		X			
SARSAT		X	X	X	X
ADCS		X	X	X	X

Non-manifested (Integration only provided for specified orbit)

SESS (Aurora, TPS, SEM) NOTE: (SEM replaces MEPS, HEPS, LEPS)		X		X
Survivability Sensor	X	X	X	X
ERBS			X	
ALT		X		X
TSIS		X		X
OMPS Limb	X		X	
APS			X	



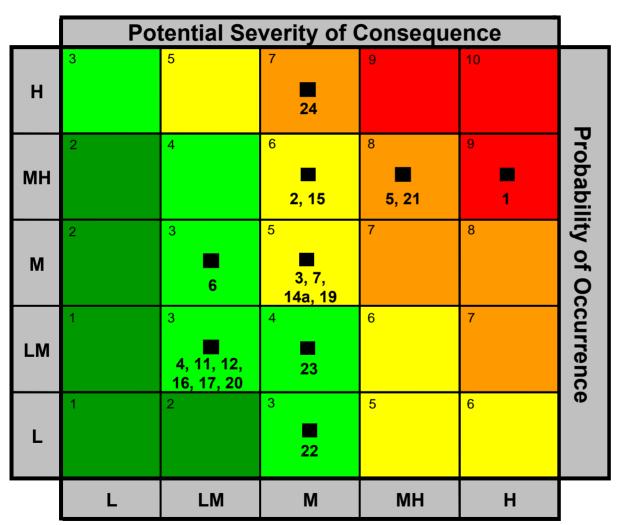
NPOESS Program Assessment



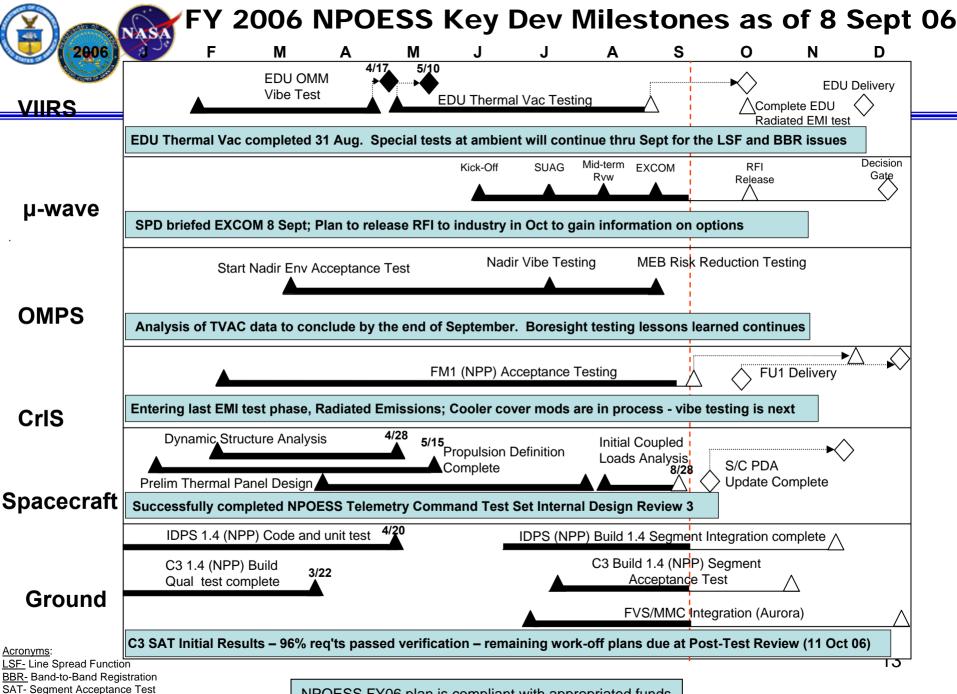


NPOESS Program Risks

(All Program Level Risks will be Updated with 07 Replan dates at Sept RMB)



- 1. VIIRS Delivery and Ease of Integration for NPP
- 2. Operational Algorithm Readiness
- 3. IDPS Readiness for NPP
- 4. CrIS Delivery and Ease of Integration for NPP
- 5. Delivery and Integration of first CMIS instrument (Deleted)
- 6. Security Accreditation
- 7. Cal Val Readiness
- 11. NPP Mission Integration and Readiness Support
- 12. Software Development
- 14a. FTS
- 15. EDR Quality
- 16. Instrument and Payload Interface Development
- 17. Frequency Registration
- 19. Landing Rights
- 20. System Interoperability
- 21. OMPS Delivery for NPP
- 22. FPGA Reliability Impact to NPP Delivery (Deleted)
- 23. EEMTB Development
- 24. Parts Obsolescence

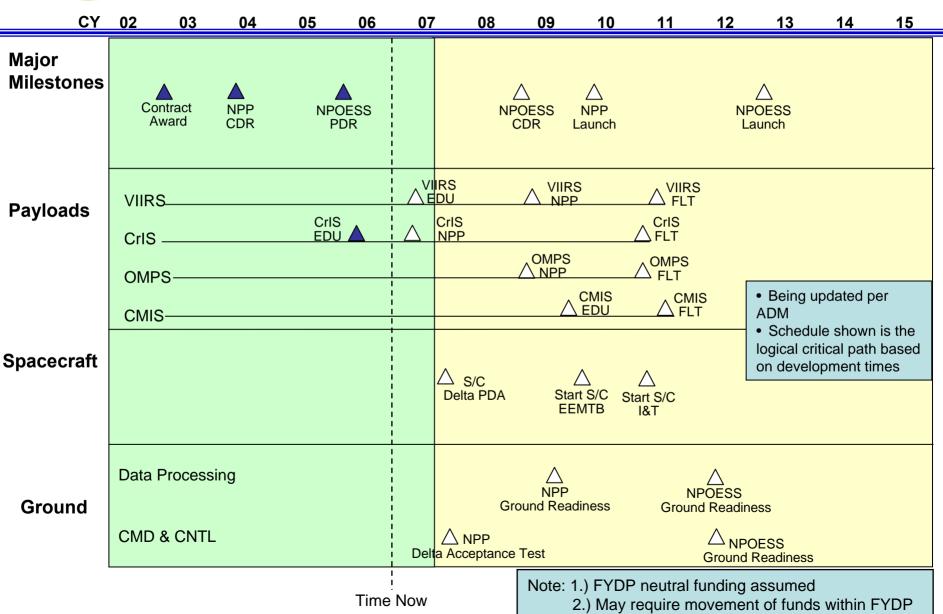


NPOESS FY06 plan is compliant with appropriated funds

RFI- Request for information



NPOESS Program Schedule





SafetyNet[™] Status

	Site Location	Proposed Agreement Type	Install Date	Spectrum License Status	IPO Actions	
Phase	Australia	Govt.	2010-2011	New Application Needed	Need letter from Aus DoD and from Australian BOM with NPOESS benefits. BOM letter in work. Checking with Aus DoD on status. Will need to work Implementation Plan via IA for Aus DoD and BOM	
	Norway	KSAT Subcontract	2010-2011	License Approved		
_	USA: AK	Commercial	2010-2011	In work		
	USA: FL	Commercial	2010-2011	In work		
7	Antarctica	NSF MOU	2010-2012	Complete	DOC ARB and State Dept clearance received. IPO signature on MOA received. FY06 funding at risk – investigating options with Program Control	
Phase	Brazil	Commercial	2010-2012	Application Submitted		
se 2	India	Govt.	2010-2012	Application Submitted	Support ISRO meeting, when scheduled.	
	New Zealand	Commercial	2010-2012	On hold		
	S Africa	Commercial	2010-2012	Application Approved		
	Chile	Commercial	2014-2015	Application Ready for Filing		
	S Korea	Commercial	2014-2015	In work	IPO letter sent. No action requested.	
Phase 3	Spain	Commercial	2014-2015	In work	Need assistance from NOAA & NTIA frequency personnel in NASA ESA coordination issues. No IPO action requested.	
	USA: AZ/CA	Commercial	2014-2015		NESDIS FM working coordination issues with NASA White Sands; No action requested at this time	
	USA: GU	Commercial	2014-2015	In work		
	USA: HI	TBD	2014-2015	In work	Multiple good candidate sites identified, all govt land. See next slide.	



Summary

- A new program has emerged from Government mandated restructure
- 2007 program planning is almost complete
- 2008-2013 planning to be completed by October 2007
- NPP planned to be launched in Sept 2009